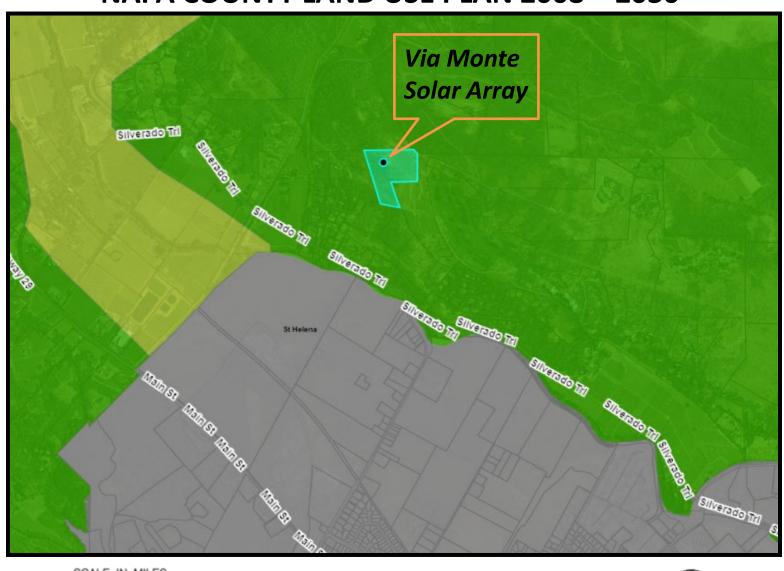

"J"

Graphics



NAPA COUNTY LAND USE PLAN 2008 - 2030



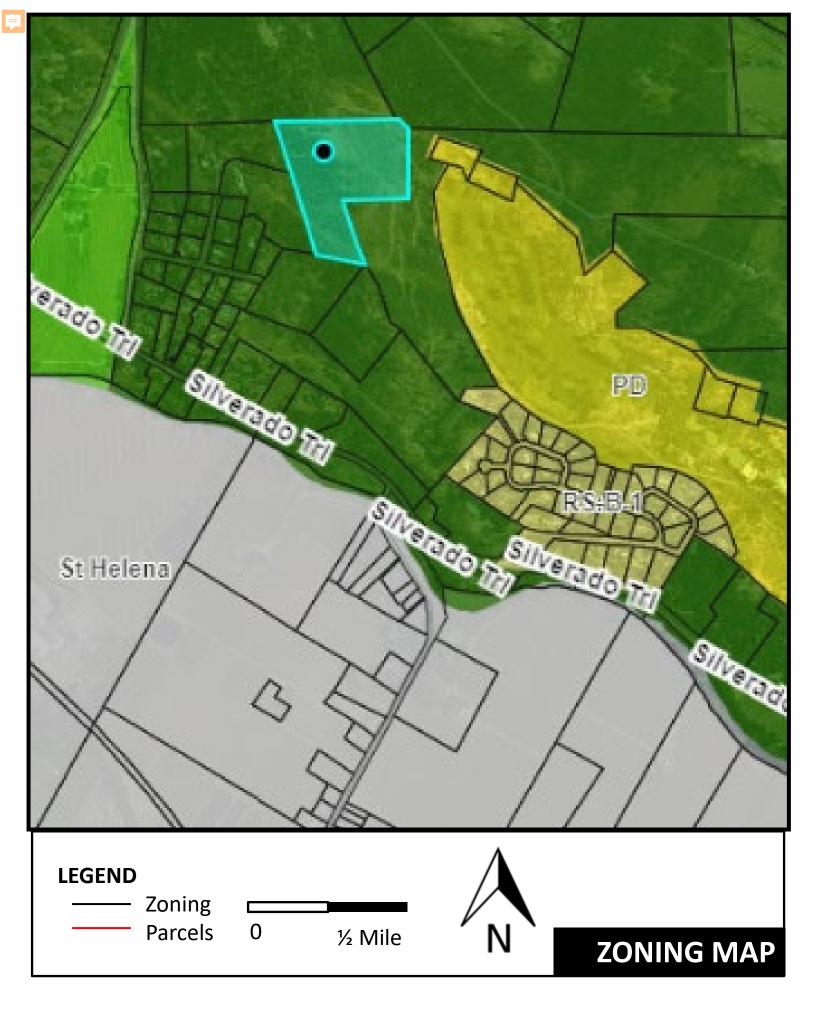


Agriculture, Watershed & Open Space



APN: 025-300-037-000 Map Date: 1-2-2024

Agricultural Resource



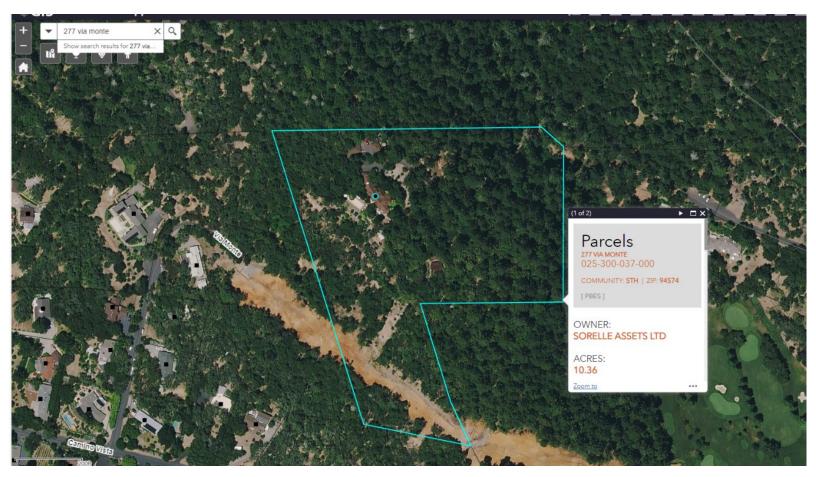
P23-00229 APN(S): 025-300-037-000 Map Date: 1.2.2024





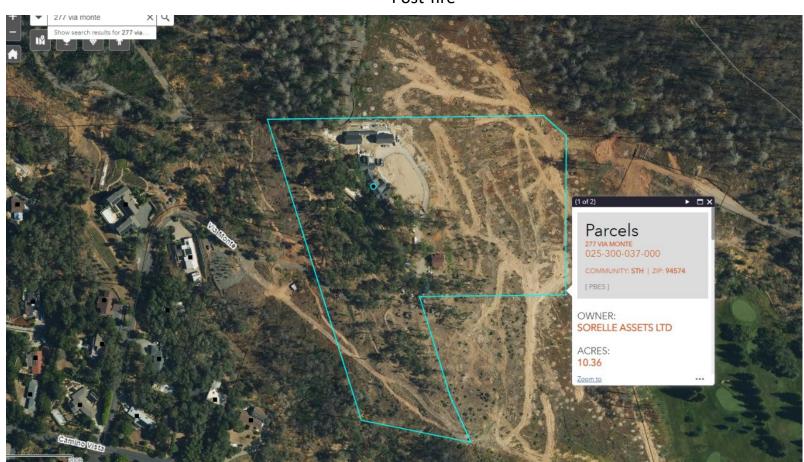


Existing Conditions

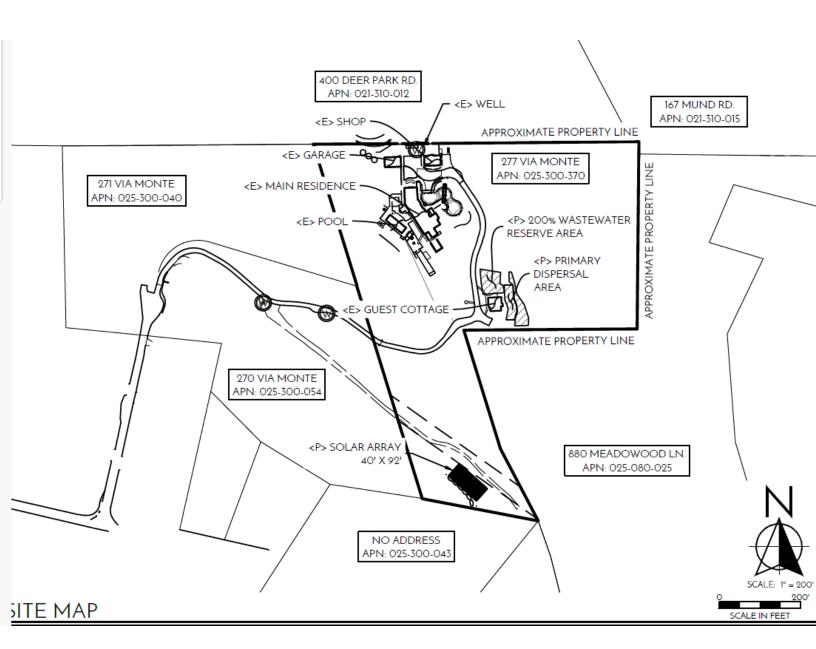


Pre-fire

Post-fire



Site Plan



Array details

